
TAHARKONDAPUR

(District- Karimnagar)

GROUP 15

Ankit Yadav(GL)
Priya Sharma (AGL)
Khushi Meena
Lakshita Chauhan
Suman Sharma
Tushar Prakash Singh



Basic Data for Perusal



- No. of households 152
- Total Population 514
- Accommodates only 2 categories namely (SC) and (BC).
- Population being 514 (SC- 128 and BC- 386)
- Voter Strength 391 (females- 194 and male- 197)
- Though not sufficient to exist as a GP, but was made a GP in 2018 by Telangana Govt.


Institutional Details



SI. NO	Institution Type	No. of Institutions
1	Primary School	1(Non Operational)
2	Nursery	1
3	Palle Prakruti Vanam	1
4	Anganwadi Center	1
5	Dumping Yard	1
6	Overhead Water Tank	1
7	Vykunta Dhammam	1
8	Segregation Shed	1



Social and Resource map





A peek into Taharkondapur

- Around 40 years back people settled here due to submergence (by lower Manneru Dam) of their native village.
- Was part of Cherlabhutkur untill 2018
- First election conducted in 2019
- Model Village under Swachchh Bharat Mission
- ODF+ Village





List of Activities Done

- Interaction with elected representatives and other officials serving in village.
- Interaction with beneficiaries of various pension schemes.
- Transect Walk and preparation of social and resource map of the village,
- Interaction with farmers and related discussions.
- Visited various institutions such as Anganwadi Centre, Segregation Shed,
 Crematorium, Palle Prakruti Vanam, Community Meeting Centers.
- Visited households, discussed schemes, met BPL card holders, specially abled people and gathered valuable insights."
- Participation in Bathukamma festival.



Employment throughout the year (MGNREGA)



Importance of Institutions for villagers




PRIMARY nerlabuthkus GRAM PANCHAYAT OFFICE TRANSP-ORTATION Chamanhalle Taharkondapur FAIR
PRICE
SHOP PRIMARY CENTRE

.

Transect walk

- Observatory walks across the village accompanied by the villagers
- Visit to households and interaction with the people
- Agricultural lands occupy about 55% of the geographical area of the village
- Roads are well developed
- Caste based division in settlements was seen
- Irrigation channels were well maintained
- Socio-economic and resource map was developed through people's participation
- Working of various institutions and activities carried out by the Gram Panchayat were also observed





Education : A MEANS FOR BRIGHTER FUTURE



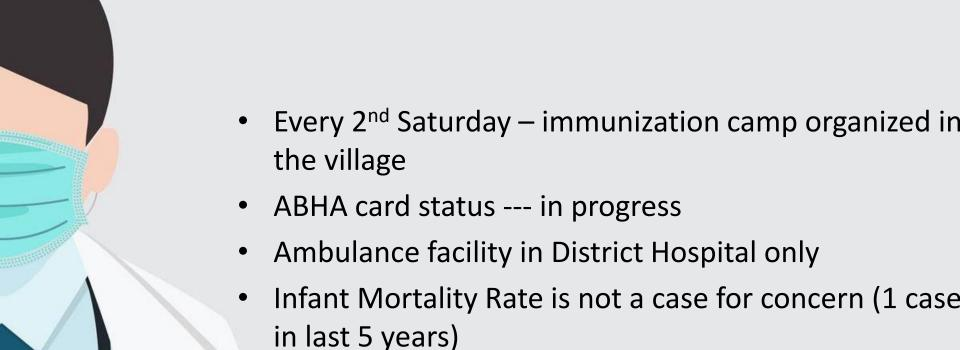
- 1 Non functional Primary School
- Children go to nearby village to study
- Ratio of Girls to Boys (enrolled) 3:2
- Parents are willing and aware of importance of education for their children
- Private Schooling DOMINATES
- Transport facilities and connectivity to schools needs to be improved

SCHEMES RELATED TO EDUCATION

- CM breakfast
- National Means Cum Merit Scholarship (8th class)
- LAKSHYA Scheme for Improving result of Class 10th
- UNNATI Scheme for 6th to 9th (to compensate learning loss during COVID)
- Interactive Flat Panels(IFP) Infra developing to encourage DIGITAL LITERACY
- Mana Ooru-Mana Badi Sheme (Our village Our School), for rejuvenation of school INFRA.

HEALTH: The Real Wealth

- There is a need for sub center in the village
- 1 PHC in Chamanpally and 1 Sub Center in Cherlabhutkur
- 1 ANM, 1 ASHA, 1 ANGANWADI worker for the village
- Basic medicines provided by ASHA as FIRST AID
- Seasonal Diseases reported, no serious illness
- 1 female doctor in Chamanpally handles pregnancy cases
- No Diagnostics Equipment available at al the 4 sub centers
- District Govt Hospital at Karimnagar (20 KMs)
- Sufficient supply in the medicines, but public do not use them all
- One Doctor for every sub center under Palle Dawakhana



Only 2 cases reported in COVID Period

104 Medicine Ambulance ---- Once in a Month

Health Schemes

- AROGYA SCHEME: for surgery upto 5 lakhs for BPL card Holders
- Rs. 2000/- month to filarial patient (till cure)
- KCR Kit Scheme ----Baby kit and Financial Assistance---
 - For Boy Rs.12000/- + Kit
 - For Girls Rs.13000/- + Kit


Agriculture

- Main crop Paddy
- Irrigation Sources
 - 1. Tube wells
 - 2. Canals
 - 3. Open wells
- •70% farmers have their own land
- 30% are tenants farmer



Types of soil

- Red Loamy soil
- Black cotton



Schemes related to Agriculture

- Rythu Bandhu Per acre farmer get Rs. 5000
- Rythu Bima Financial relief to dependents of farmer in case of loss of life (Rs. 5 lakhs)
- Loan waiver Upto 1 lakh waiver





Classification of Farmers

- Small Farmers. 86%
- Medium Farmers.9.5%
- Large Farmers.4.5%

1- 5 acre

5 - 7.5 acre

7.5 above acre







Anganwadi




- Take care of 3 months pregnant mothers to 6 years old children
- 3 month 6 month pregnant mothers are given 1
 boiled egg + Supplement
- 6 month 9 month pregnant mother are given 1 boiled egg + Supplement + Milk
- After baby birth 16 eggs per month till 3 years
- 3 5 years children attend Anganwadi center where they are given 1 boil egg + snacks
- Every month height and weight of children is measured to check child growth and health monitoring card is maintained

Anganwadi



- If a child is found malnourished they are provided nutrition accordingly
- Primary education is being provided to the children up to 5 years of age.


















- 10 SHGs each group consists of 10 women
- 2 meeting held each month
- 1st meeting Saving and loan payment
- 2nd meeting Decide health & Nutrition, problem, discussion on loan requirements
- For each group one leader and one Assistant leader

Livestock Rearing &care



- Veterinary hospital is at Mandal level
- Each village has a GOPAL MITRA for immediate treatment
- Buffalos are reared in max houses
- No sheep as there are no shepherd community
- Treated 16 lumpy cases
- FMD vaccination in every 6 month
- Para grass is given as fodder



- Insurance only for animals bought on loan
- Deworming is done every six months



Telangana ku Haritha Harram

- Number of plants planted 5778
- Number of plants survived 3765
- Survival rate 65.16%
- Sapling are planted on sides of roads and canal
- Increased the greenery of village
- Around 70% increase in green cover
- This is done under MNREGA















Vaikuntha dhammam

- Extent 0.03 acres
- Inaugurated in 2020
- 2 platforms for cremation
- Separate washrooms for male and female
- Showers available
- Bio fencing





SEGREGATION SHED

- Extent 0.02 Acres
- Garbage is separated into recyclable and non recyclable items
- Wet waste converted into compost
- Bio fencing available








Palle Pragathi vanam

- Extent 0.13 acres
- Around 1600 plants
- Both fruit and flower bearing plants
- Walking track



Mission Bhageeratha

- All the households in the village have tap drinking water supply
- 40,000 Litres water provided to the village on daily basis
- Additional 80,000 Litres of water provided by Gram Panchayat to meet the demand of the village households





Swachh Bharat mission



- Village declared ODF+ in 2021
- Every household has its own toilets
- Segregation Shed is constructed at the outskirts
- Water quality of the village is checked regularly (frequency being 2 months)
- Disinfectant spray at regular intervals








MGNREGA

All construction works regarding GP are done by workers of MGNREGA

- Demand for work by villagers is met within a week
- 110 Job Cards, 293 Wage Seekers
- Average Wage Rate provided (latest) Rs. 272
- Bills for clearance of payments submitted every week







Pensions

- 44 Old Age Pension Beneficiaries (Rs.2016/month)
- 4 Disabled Pensioners (Rs. 3016/- month)
- 9 Widow Pensioners (Rs. 2016/- month)









Shaadi Mubarak/kalyan lakshmi

- 13 Beneficiaries registered with GP Secretary
- Helping the Bride family to cater some of the expenses in marriage
- Started in 2016 with 51000/- per cases, now enhanced to 1,00,116/-

Dalitha bandhu

- For SC BPL Card holder
- 29 beneficiaries families
- Rs. 10 lakhs assistance is given
- From this money beneficiaries bought
 Tractors, Earth moving equipment, Harvesters
- Improved living standards







Bathukamma – A Unique Experience





Thank You!!!

