
Village presentation

Village Gadkole

Team 15

Haris Bin Zaman Prashant Sagar Rakesh Sharma Sachin Bansal Shailesh Meena







<u>Village Profile of Grama Panchayth –</u>

1) District : Nizamabad

2) Mandal : Sirikonda

3) Grama Panchayath : Gadkole

4) Habitations of Grama Panchayth : 02(Pusala Thanda, Thallagundu)

5) Geographical Area : 1489 Hectares

6) Village Revenue Land : 3085 Acrs

7) Village Borders : Ramadugu,Gaddameedi T ,Honnajipet,Mush

14) <u>Voters:</u>

Name of the Assembly Constituency	PS No.	Male	Female	Total	BLO Name with Cell No.
	53	321	362	683	K Sayanna
Nizamabad(Rural)	54	330	302	632	Rajaram
	55	296	297	593	Gangadhar
	56	234	359	593	Shyamala
	Grand Total:	1181	1320	2501	•

17) Drinking Water Facility:

Sl.No.	Туре	Capacity	Number of Tanks	Location
1	OHSR(PWS)	60KL	1	Near School
2	OHSR(PWS)	60KL	1	Near Rokkam Sampath House
3	OHSR(PWS)	60KL	1	S C Colony
4	OHSR(PWS)	60KL	1	Indiramma Colony
5	OHSR MINI	20KL	1	At Pusala Thanda
6	MPWS	2.5 KLT	1	At Pusala Thanda near babya House
7	MPWS	5 KLT	1	Near Yanampally Gangaram House
8	MPWS	5 KLT	1	Near Katta Ushanna House
9	MPWS	2.5 KLT	1	Near Chakali Gangaram House
10	MPWS	2.5 KLT	1	Near Gundla Gangadhar House
11	MPWS	2.5 KLT	1	Near Vadla Sailu House
12	MPWS	2.5 KLT	1	Near Mangali Limbaiah House
13	MPWS	2.5 KLT	1	At Bus Stand
14	MPWS	2.5 KLT	1	Near Thalari Rambhai House

18) PWS Borewells:

SI.No	Location of the Borewell	Approximate Depth	Weather it is Working or Not Working
1	Burugu Tank	320FT	Working
2	Near Vaagu Gadde	350FT	Working
3	Gachubhai Adakattu House	350FT	Working

4

No.of Public Stand Post:	No.of Taps	No.of Hand Pumps
5	458	0

20) Sanitation:

No.of Side Drains : 53

No.of Individual House Hold Latrines: 872

No.of Burial Ground : 1

No.of Tri Cycles(Using for Garbage) : 1

No.of Dumping Yards : 1

22) Rural Power Supply:

a) Line Men : M Siddaiah

b) Power Sub Station : Gadkole 33KV

c) Total Transformers : 4

d) Total Power Connection : a) AGL - 620

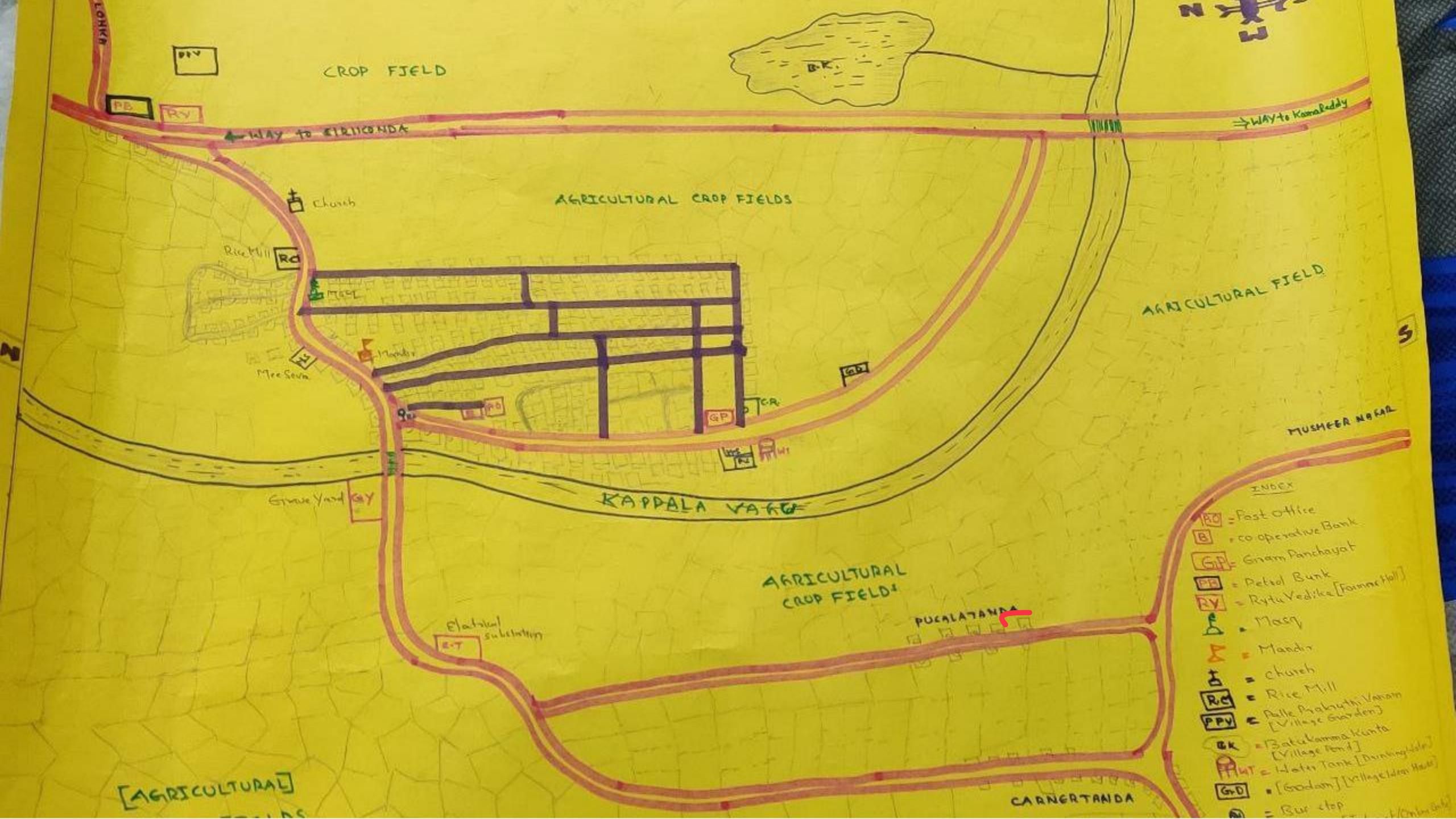
b) Domestic - 1100

Village folklore

Village mythology

The village started from this temple. One day bulls went and sat in an area and that became the modern gadkol village







Problems preference ranking

Problems	USha	Proghont	Lakshni	Keshau	Yash	Jotal
Water	9	8	7	4	7	39
Health	8	8		9	9	41
Sanitotim	10	10	9	9	8	46
Liquor	3	4	3	3	2	15
Electricity	10	9	8	9	8	ЦY
Tramport	6	7	8		8	36
Education	7	7	6	4	7	3\
Bonk	9	5	8		6	34

Agro-Economy

- * Soil: block soil.
- Farm labour get around Rs. 200, which is below NREGA Wages in the region
- Landless labourer are local and mainly dependent on farm labour



MGNREGA



- Watershed development in nearby forest area
- The arid land is being reclaimed

31) MGNREGS 2021-22

a) Name of the Name of the Panchayat Secretary: Allakonda Prashanth

b) No.of Job Cards : 682

c)No. Of Wage Seekers : 1436

d)No. Of Active Wage Seekers : 861

e) No.of SSS Groups : 29

f) No.of SSS(PHC) : 1

g) No.of SSS(Temporary) : 8

h) Total Labours : 861

i) Identified Works in 2021-22:8







Village garden

- The government is developing a Gram Vatika
- This particular garden is being developed at the top of an arid hill.
- Bringing water to the top has huge cost.



Gram nursery

- The government is developing a nursery in every Panchayat.
- It is used for afforestation in the area with focus on endemic vegetation



Ryutu Vedika

- It is the meeting hall for farmers of the village
- It was under construction when we visited



The local bank


- Over 80% of villagers have bank account
- Most loans are formal from banks
- Major centre for DBT.
- ♦ 830 → Ryutu Bandhu beneficiaries
- Receives remission from villagers outside India



Anganwadis

- * There are 2 centres with 20 and 14 children
- Caters to 10 pregnant and 7 lactating mothers
- There has been zero IMR and zero MMR for past 2 years










Mid-day meal

- The meal is served to over 200 students
- The kitchen used woods instead of gas & stork citing lack funds and rising prices









Education

Village has school till class 10th









The village map

- It was made by loess with a little help & guidance from our side
- It helped villagers have a holistic idea about their surrounding



23) Education:

SI.No	Name	Govt/	No.of	Name of	the Child	ren's	Name of the HM With with Cell No.	No.of Teachers including	
of the School		Private	Room	Boys	Girls	Total		НМ	
1	ZPHS	Govt.	10	54	43	97	Lalsingh	9	
2	MPPS	Govt.	6	67	63	130	Ravinder	3	

Health centre

- Village has health sub-centre
- Nearest hospital is 15 kms from the village
- ♦ Major health issues: BP/Sugar → anaemia
 →2TB Cases
- 35 cases during Covid with No deaths



24) Health Sub Centre:

Sub Centre Weather it		Immunizatio	ANM Name with	April to December			
Head Quarters Village	is Own/ Rented Building	n Days	Cell No.	Pregnants(ANC)	High Risk Cases	Still to Birth(PNC)	Child Immuni zation
Yes	Rent	4	G Vanajarani	285	11	-	22

25) Women and Child Welfare:

Sl.No	Annganwadi Centre Code	No.of Children's	Lactating Womens	No.of Pregnant Women's	Own Building or Rental Building	Name of the Annganwadi Worker with Cell No.
1	180	80	12	5	Own	P Rajitha 9573156630
2	145	81	7	10	Own(Repare)	L Pushpa 8985894253
3	146	98	4	6	Own/Free	A Sunitha 9573776110
4	172	16	3	1	Free	V Sunitha 8106265167

Hill top Temple

- The area earlier was Naxal affected
- This temple at the top remains deserted and villagers say it used to be hideout for Naxals
- It is visited by villagers on Social occasion



Suggestion

- 1 crop diversification
- 2. Establishing a dedicated Health centre
- 3. Introducing computers and internet to schools
- 4. Laboratories in High school
- 5. developing nearby forest as tourist spot

