SAKERA VILLAGE VISIT-ADILABAD DIST.

BY: Group 2

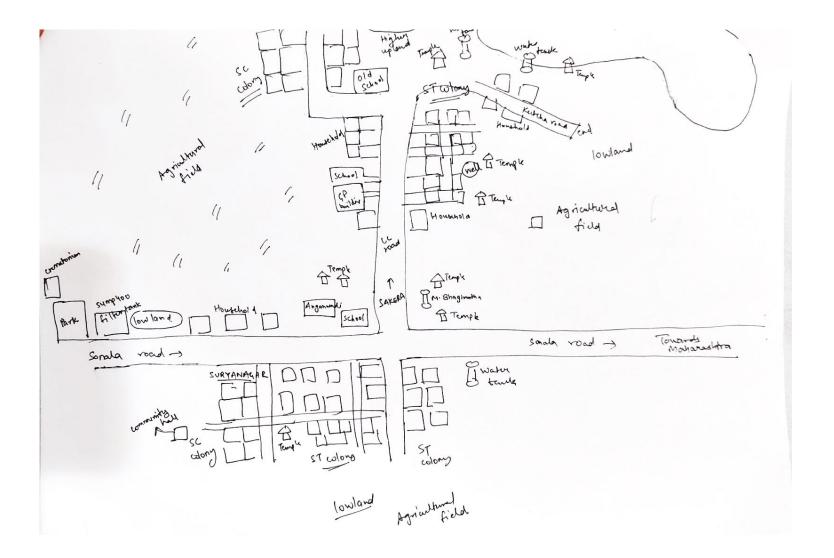
- Mohammed Mustafa Aejaz IRTS D50
- Sameer Saurabh IRTS A41
- Manish Kumar Verma IFS A08
- Sanjith Kumar IP&TAFS D22
- Chaoramale Pandurang Gorakh IPoS A27

VILLAGE VISIT FRAMEWORK





TRANSECT WALK

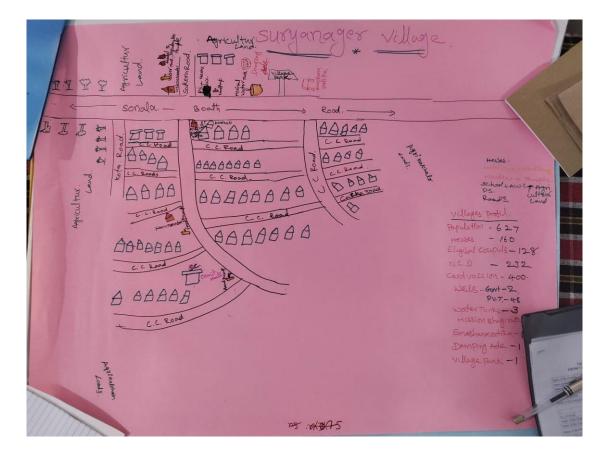


TRANSECT WALK MAP





Resource Map and Social Map









Village at a Glance

Population Data

ST		SC		Others			Total				
Male	Female	Total									
562	545	1107	112	100	212	3	3	6	677	648	1325

Agriculture

Kharif	1516 acre
Rabi	350 acre
Total Cultivated land	1490 acre
Non Agricultural usage land	27.20 acre
Total Government land in the village	189.08 acre

	• Total area: 3520 Acres above Sea level
	Altitude: 293 meters.
Geography	Climate: Monsoonal
	 Plain Area except few small hills
	Red & Black Soil
	 Vegetation: moist deciduous, dry deciduous and tropical thorn type

Education

Name of the	Toilets	Play Ground	Strengt	h	Total	
School			Boys	Girls		
Primary School 1	Yes	No	40	33	73	
Primary School 2	Yes	Yes	28	20	48	



Financial aspect

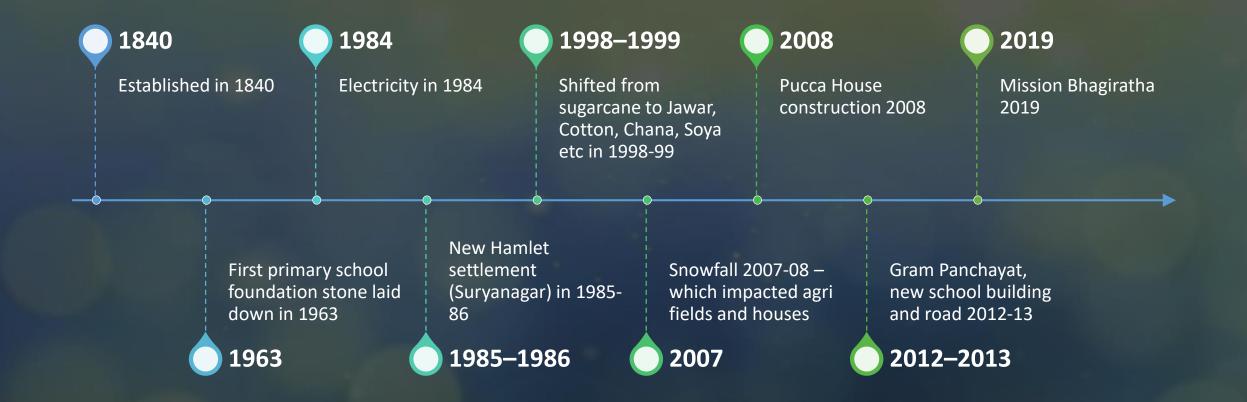
1.9 lakhs per month allotted for Gram Panchayat MPP fund around 7-8 lakhs per month



Socio-Economic Infrastructures

Household with Tap connection – 100% Household with electricity – 100% Household with toilets – 90% Open well - 1 ; Handpumps – 3 Higher Education PG and above – 15 people NO PHC/Sub-PHC

Historical Timeline



Problem Preference Ranking Matrix

Persons	Ravi	Krishna	Pandit	School T.	ANM	Santosh	Shankar	Total	Rank
Problems									
D. Water	2	1	1	4	3	1	3	13	1st
Sports Ground	12	11	12	5	6	7	12	65	9 th
Solid Waste Dumping space	9	8	7	6	5	3	4	42	5 th
Double Bed room	1	2	2	8	7	5	2	27	2 nd
Dalit bandhu	4	4	4	7	8	9	10	46	7 th
Land for landless SC	5	3	5	9	12	2	9	45	6 th
SBM	6	7	6	3	4	4	1	31	3 rd
Electric machine in Cementary	10	10	8	10	11	12	11	72	11th
Toilets and Compound wall in	11	5	9	2	10	6	5		8 th
School								48	
Anganwadi Building	3	6	11	1	2	8	6	37	4 th
PHC/Sub-PHC	7	9	3	11	1	10	7	48	8 th
PDS identification	8	12	10	12	9	11	8	70	10 th



PDS, SBM, Tap Connection

Well -> Mission Bhagiratha

GP nursery, Park and Vermicompost Unit





Girls Residential School



Primary School





Women's Day Celebration



Action plan :



1. Proper drainage system need to be put in place.



2. Park area within 500 mts of habitation, will ensure proper usage.



3. Startegy adopted by the model village may be implemented in the nearby villages as a pilot project, to increase ODF villages.



4. Policy change in housing scheme



5. Third party authentication opportunity for single member household to ensure reach of all products.



6.Improving overall infrastructure at village level.



Thank You